

Distr.: General 3 July 2025

Original: English

Seventy-ninth session Agenda item 75 Oceans and the law of the sea

## Note verbale dated 20 June 2025 from the Permanent Mission of Libya to the United Nations addressed to the Secretary-General

The Permanent Mission of the State of Libya to the United Nations has the honour to convey the deep concern of the Government of National Unity regarding recent developments in the eastern Mediterranean.

The Government has taken note, with profound dismay, of the contents of issue No. 3335 of the *Official Journal of the European Union*, dated 12 June 2025 (see annex II),\* which reports that the Hellenic Republic has announced an international call for tenders to grant permits for the exploration and exploitation of hydrocarbons in maritime areas located south of the island of Crete. These areas fall within maritime zones that remain subject to an unresolved dispute between Libya and Greece.

The Government of the State of Libya considers this action a clear infringement of its sovereign rights and a unilateral measure lacking any legal basis or bilateral agreement. It constitutes a serious breach of international law, particularly the provisions of the United Nations Convention on the Law of the Sea, and undermines the principles of mutual respect and peaceful dispute resolution.

Accordingly, Libya registers its formal and unequivocal objection to this initiative and calls for strict adherence to the principles enshrined in the Charter of the United Nations and relevant international legal instruments governing the peaceful settlement of maritime disputes.

Libya reaffirms its steadfast commitment to constructive dialogue and negotiation and categorically rejects any attempt to impose a fait accompli in areas where no legal agreement has been reached. The Government urges the international community – under the leadership of the United Nations – to uphold its responsibility in preserving peace and stability in the Mediterranean region and to discourage any actions that may lead to escalation.

It is pertinent to recall that this is not the first instance in which the Government of Greece has granted exploration licences in areas located within Libya's maritime boundaries. Previous licences were awarded to the French company Total and the American company ExxonMobil. The latter subsequently acquired Total's stake and proceeded with exploratory activities, including a 2D seismic survey in 2022 and a





<sup>\*</sup> Circulated in the language of submission only.

3D survey in 2024, followed by an announcement of its intention to drill an exploratory well.

In light of the above, the Permanent Mission of the State of Libya to the United Nations respectfully requests the circulation of the present note verbale and its annexes as a document of the General Assembly, under agenda item 75.

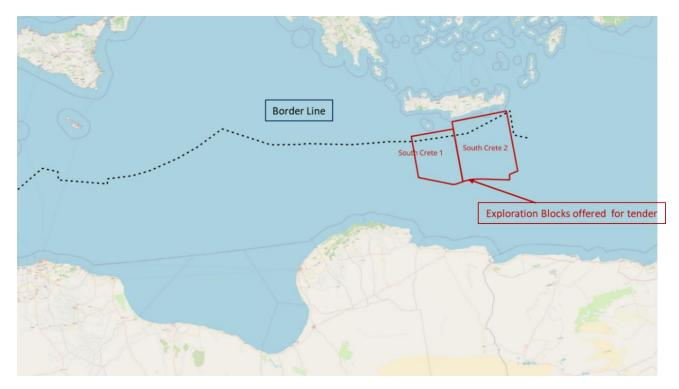
Annex I to the note verbale dated 20 June 2025 from the Permanent Mission of Libya to the United Nations addressed to the Secretary-General

### **Report of the National Oil Corporation on Greece's offering for exploration blocks in Libyan submerged waters**

### 17 June 2025

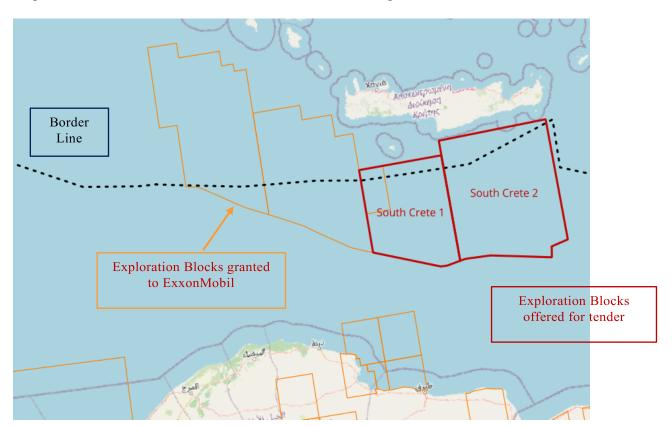
- On 13 June 2025, the Government of Greece announces international tendering to grant licences for exploration and hydrocarbon exploitation in specific offshore areas south of Peloponnese and Crete island. This means that the specified period for submission of binding offers, which is 90 days, has started effective as of this date.
- This announcement comes after the expression made by Chevron in March 2025, regarding its interest in conducting hydrocarbon exploration in the offshore areas located south Crete 1, and south Crete 2 (map 1),\* within the areas specified during the international tender launched in 2014.
- Two of the announced areas, which are Crete 1 and Crete 2, are located geographically within the Libyan maritime areas (over which the two countries have different claims in their entitlement), the acreage of the two areas is 23,300 km<sup>2</sup>, and more than 85 per cent of that acreage falls south of the border line that separates Libya and its neighbour, Greece.
- It is worthwhile to mention that the Government of Greece has granted two blocks located within the Libyan maritime borders to both Total and ExxonMobil (map 2);\* ExxonMobil subsequently acquired Total's share and followed that by conducting exploration activity constituted in a 2D seismic survey in 2022, and a 3D seismic survey in 2024, along with its announcement of an intention to drill an exploratory well.

<sup>\*</sup> Circulated in the language of submission only.




Map 1, illustrates the offered blocks for tender

Map 2, illustrates the offered blocks for tender, and the blocks granted to ExxonMobil



# Annex II to the note verbale dated 20 June 2025 from the Permanent Mission of Libya to the United Nations addressed to the Secretary-General

of the European Union	01202512225	C :				OJ C, 12	
	C/2025/3335	12.6.3					
NOTICES FROM MEMBER STATES					WG5 1984		
Notice from the Government of the Hellenic Republic concerning Directive 94/22/EC of the European Parliament and of the Council on the conditions for granting and using authorisations for the prospection, exploration and production of hydrocarbons (C/2025/3335)				Area	Longitude	Latitude	
			South of the Peloponne	outh of the Peloponnese	20° 54' 57.56"E	36° 49' 56.28"N	
					20° 59' 57.57"E	36° 49' 56.28"N	
	(4202)(555))				20° 59' 57.57"E	36° 39' 56.27"N	
					21° 09' 57.58"E	36° 39' 56.27"N	
IOTICE ANNOUNCING AN INTERNATIONAL CALL FOR TENDES: FOR GRANTING AND USING AUTHORISATIONS OR THE EXFLORATION AND EXFLOITATION OF HYDROCARBONS IN MARITIME AREAS TO THE SOUTH OF THE ELOPONNESE (Blocks 'A2' and 'SOUTH OF THE FELOPONNESE) AND TO THE SOUTH OF CRETE (Blocks 'A0UTH OF CRETE L' and 'SOUTH OF CRETE 2')					21° 09' 57.59'E	36° 34' 56.27"N	
					21° 34' 57.62"E	36° 34' 56.27"N	
					21° 34' 57.62"E	36° 29' 56.27"N	
2 August 2024, pursuant to Articl	e 2(17)(b) of Law 2289/1995 on the pro	ospection, exploration and exploitation of			22° 09' 57.67"E	36° 29' 56.28"N	
ocarbons and other provisions, as	in force ('the Hydrocarbons Law'), the co	empany Chevron Balkans Exploration B.V.		-	22° 09' 57.68"E	36° 19' 56.27"N	
builted to Hellenie Hydrocarbons and Energy Resources Management Company 5A, (HERBA 5A), an expression of terest in the granting of authoristican for eraploration and exploitation of hydrocarbons in ooe maritime area to the oth of the Peloponnese and in two maritime areas to the south of Crete, on the continential shelf of the Hellenic Republic.					22° 14' 57.68"E	36° 19' 56.27"N	
					22° 14' 57.69"E	36° 14' 56.27"N	
lilling of 12 Controller 2024 -	and the Antola O(17)(h) of the The				22° 39' 57.72"E	36° 14' 56.27"N	
ream Kyparissiakos Gulf Single Me	mber S.A. submitted to HEREMA S.A. ar	rocarbons Law, the company HELLENiQ n expression of interest in the granting of			22° 39' 57.73"E	35° 59' 56.26"N	
thorisations for exploration and exploitation of hydrocarbons in the 'A2' maritime area to the south of the Peloponnese, the continental shelf of the Hellenic Republic.					23° 04' 57.76"E	35° 59' 56.27"N	
					23° 04' 57.77"E	35° 34' 56.24''N	
		d 27201/26.3.2025 from HEREMA S.A.,			23° 19' 57.79'E	35° 34' 56.25"N	
Minister for the Environmen ΠΕΝ/ΔΥΔΡ/37580/896/04.04.202	nt and Energy issued Decisions 5 accepting the aforementioned expression	No YTIEN/ΔΥΔΡ/7030/152/21.01.2025 ons of interest and initiating the tendering			23° 19' 57.80'E	35° 19' 56.23'N	
rocedure described in Article 2(17)(b) of the Hydrocarbons Law. he Hellenic Republic, through the Minister for the Emrironment and Energy, announces an invitation to other possible arested parties to participate in this tendering procedure.					22° 54' 57.77"E	35° 19' 56.22"N	
					22° 54' 57.76"E	35° 29' 56.23"N	
					22° 14' 57.71"E	35° 29' 56.22"N	
					22° 14' 57.69"E	35° 59' 56.25"N	
he available exclusive areas are shown in Map 1 and are bounded by the following geographical coordinates:					22° 04' 57.68"E	35° 59' 56.25"N	
WG5 1984					22° 04' 57.68"E	36° 04' 56.25"N	
Area	Longitude	Latitude			21° 54' 57.66"E	36° 04' 56.25"N	
South of Crete 1	23° 34' 57.84"E	34° 39' 56.19'N			21° 54' 57.66"E	36° 14' 56.26"N	
	24° 44' 57.94"E	34° 39' 56,22"N			21° 19' 57.61"E	36° 14' 56.25"N	
					21° 19' 57.61"E	36° 24' 56.26"N	
	24° 44' 57.96"E	33° 27' 41.14"N			20° 54' 57.57"E	36° 24' 56.25'N	
	23° 34' 57.86"E	33° 43' 41.42'N		A2	20° 59' 57.57"E	36° 49' 56.28"N	
South of Crete 2	24° 44' 57.93"E	34° 49' 56.23'N			21° 19' 57.59"E	36° 49' 56.29"N	
	26° 14' 58.06"E	34° 49' 56.25"N			21° 19' 57.60"E	36° 44' 56.28"N	
	26* 14' 58.09'E	33* 27' 55.21'N			21° 24' 57.60"E	36° 44' 56.28"N	
					21° 24' 57.61"E	36° 34' 56.27"N	
	26° 00' 00.00"E	33° 24′ 56.14″N			21° 09' 57.59"E	36° 34' 56.27"N	
	26° 00' 00.00"E	33° 18' 01.04"N			21° 09' 57.58"E	36° 39' 56.27"N	
	24° 44' 57.96"E	33° 27' 41.14"N			20° 59' 57.57"E	36° 39' 56.27"N	
	24 44 5/.90 E	35° 2/° 41.14 N					



- Importance will be attached to any lack of efficiency or responsibility or non-performance displayed by the applicant in relation to obligations under concessions previously granted.
- viii) Biddable items
  - Minimum exploration work program
  - Pinancial guarantee
  - Greek State royalties
  - Capital depreciation (%)
  - Signature and production bonus
  - Training and technical support
  - Relinquishment of the original block area (%)
  - Acreage fees during the exploration phase and the exploitation stage.

ELI: http://data.europa.eu/eli/C/2025/3335/oj

4/4

3/4

ELI: http://data.europa.eu/eli/C/2025/3335/oj

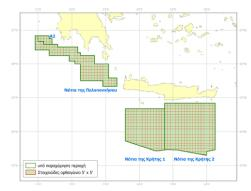
OJ C, 12.6.2025



Applicants who are found to be technically and financially qualified will be invited to compete for the areas offered. Negotiations will be conducted on the basis of the biddable items. More than one applicant may be invited to negotiate for one of the blocks.

HEREMA S.A. will grant the authorisation without prejudice to the provisions of Article 3(6) of Directive 94/22/EC. On the date of publication of this call for tenders in the Official Journal of the European Union, detailed information and all relevant documents will be posted on the HEREMA S.A. website: www.herema.gr.

#### Map 1 MAP AND ELEMENTARY GRID CELLS CONSTITUTING THE BLOCK AREAS



6/6